UMATILLA PLANNING COMMISSION MEETING AGENDA COUNCIL CHAMBERS SEPTEMBER 27, 2022 6:30 PM

1. CALL TO ORDER & ROLL CALL

2. PLEDGE OF ALLEGIANCE

3. APPROVAL OF MINUTES

3.a August 23, 2022 Minutes Suggested Action: Approval

4. UNFINISHED BUSINESS

5. **NEW BUSINESS**

5.a Bonney Ag & Auto Zoning Permit ZP-8-22 Suggested Action:

The applicant, Ken Bonney, is requesting approval to apply a portion of the 1972 Umatilla County Zoning Ordinance Light- Industrial code that allows for the planning commission to approve a different set back than what is written in the code. In this case, the request is for a ten-foot setback, with the written setback being thirty feet. His application for a zoning permit would traditionally be a Type 1 decision processed by staff but due to the code, this application has been elevated to the Planning Commission for decision. The criterion that applies is (2) Setback of Section 3.138 Dimensional Standards of the 1972 Umatilla County Zoning Ordinance Light- Industrial code.

5.b Water Tower Street Vacation SV-2-22 Suggested Action: The applicant in this matter, City of Umatilla, seek approval of a street vacation for an abandoned portion of Driver Ave.

6. **DISCUSSION ITEMS**

6.a Memo for City Council Suggested Action: At their August 23, 2022 meeting the Planning Commission directed staff to draft a memo detailing the commissions concerns for pedestrian connection to project path.

7. **INFORMATIONAL ITEMS**

8. ADJOURNMENT

This institution is an equal opportunity provider. Discrimination is prohibited by Federal law. Special accommodations to attend or participate in a city meeting or other function can be provided by contacting City Hall at (541) 922-3226 or use the TTY Relay Service at 1-800-735-2900 for appropriate assistance.

UMATILLA PLANNING COMMISSION MEETING MINUTES COUNCIL CHAMBERS AUGUST 23, 2022 6:30 PM

For more detail; a recording of the meeting is available upon request of staff

CALL TO ORDER & ROLL CALL 1.

Meeting called to order at 6:30 p.m.

- A. Present: Commissioners; Heidi Sipe, Bruce McLane, Kelly Nobles, Jennifer Cooper
- B. Absent: Enrique Navarro
- C. Late arrival: Keith Morgan
 D. Staff present: City Manager, David Stockdale, Community Development Director, Brandon Seitz, Senior Planner, Jacob Foutz.

2. PLEDGE OF ALLEGIANCE

3. **APPROVAL OF MINUTES**

3.a July 26th, 2022 Minutes Suggested Action: Approval

Motion to approve by Commissioner Nobles, seconded by Commissioner Sipe. Motion Carried by consensus vote 4-0.

- **UNFINISHED BUSINESS** 4
- 5. **NEW BUSINESS**

City of Umatilla Zone Change ZC-2-22 Suggested Action: 5.a

The applicant, City of Umatilla, is proposing to amend the Chapters 11 of the City of Umatilla Zoning Ordinance, and Title 4 of the Code of Ordinances of the City of Umatilla. The amendments will remove restrictions for poultry within City limits and establish a permit system for the keeping of poultry in residential zones.

Chair McLane opened the hearing and read into the record the Public Hearing Opening Statement and asked if there was any challenge to jurisdiction, conflict of interests, or ex-parte contacts. None, Chair McLane opened the hearing and asked for the staff report.

Planner Foutz summarized the findings and make a staff recommendation of recommendation of approval to City Council.

Chair McLane asked for public testimony in favor.

Ian Enriquez of 405 Naches Court, Umatilla, OR testified in favor of allowing chickens and asked why there is not a certain number allowed without a permit.

Chair McLane asked for public testimony in Opposition.

Chair McLane asked for neutral public testimony.

Chair McLane asked for rebuttal.

Planner Foutz as applicant stated that a certain number without a permit could make code enforcement more difficult.

Chair McLane called for a motion to close the hearing of ZC-2-22. Motion to close by Commissioner Sipe. Second by Commissioner Nobles. Motion carried 4-0

Chair McLane asked for any comments or deliberation.

The planning commission discussed the three options and decided that they like option 2, replacing number 11 on option 2 with number 11 from option 3.

Chair McLane called for a motion to recommend approval of ZC-2-22 with option 2, replacing number 11 on option 2 with number 11 from option 3. Motion to approve by Commissioner Sipe. Seconded by Commissioner Cooper. Motion carried 4-0

5.b Project Path Conditional Use CU-1-22 Suggested Action:

The applicant, City of Umatilla, is requesting approval of a conditional use and site plan approval to bring together services to assist individuals and families facing homelessness with the objective to move them into and through transitional housing to permanent housing. A suite of services will be delivered or available by referral that include sleeping areas, kitchen and meal services, basic medical, dental and vision services, educational services, behavioral health services, access to job opportunities, and transportation services. The proposed homeless resource and housing facility is proposed to be developed on Tax Lot 2300 of Assessor's Map 5N28E22.

Chair McLane opened the hearing and read into the record the Public Hearing Opening Statement and asked if there was any challenge to jurisdiction, conflict of interests, or ex-parte contacts.

Commissioner Nobles noted his family owns property adjacent to the property

Chair McLane noted that his wife was the consultant the City hired.

Chair McLane called for the staff report.

Consultant Carla McLane gave the staff report and applicant testimony, going over the criterion that must be met for the conditional use application. The commission asked and discussed clarifying questions with staff in regards to the application

applicable standards.

Chair McLane asked for the applicant's testimony. David Stockdale, the city manager for the City of Umatilla presented testimony on behalf of the

David Stockdale, the city manager for the City of Umatilla presented testimony on behalf of the applicant. Roger Condie, 80450 Culp Lane, Hermiston, OR 97838, the interim director for stepping stones alliance presented testimony as the applicant and explained some of the operating procedures for the proposed conditional use. Chair McLane asked for public testimony in favor. Kristen Owen, 595 NW 11th Street, Hermiston, OR 97838, confirmed her organization Umatilla County behavioral services will partner with stepping stones and testified in favor of the application. Glenda Moyer, 1319 Z Street, La Grande, OR, testified in favor of the application. Dan Dorran, 960 SW 7th Street, Hermiston, OR 97838, commissioner from Umatilla county, offered the counties support and testified in favor of the application.

Sierra Gilman, 510 Sunset Drive, Hermiston, OR 97838, testified in favor of the application.

Sandy Fancis, 250 W Bebee Ave, Hermiston, OR 97838, testified in favor of the application.

Brandy Medrano, 235 NW Butte, Hermiston, OR 97838, testified in favor of the application.

Angela Pursel, 705 East View Drive, Hermiston, OR 97838, of Marthas House, testified in favor of the application.

Chair McLane proposed a five-minute recess. The Commission agreed.

Chair McLane asked for public testimony in Opposition.

Kim Nobles, 81299 Cooney Lane, Hermiston, OR 97838, testified against the application.

Clyde Nobles, 650 Monroe Street, Umatilla, OR 97882, testified against the application.

Betty Nobles, 650 Monroe Street, Umatilla, OR 97882, testified against the application.

Thomas Wood, 30052 three-mile lane, Hermiston, OR 97838, testified against the application.

Paul Mcdonough, 30240 Bensel Road, Hermiston, OR 97838, testified against the application.

Sam Nobles, 81776 Lind Road, Hermiston, OR 97838, testified against the application.

Ron Williams, 81775 Lind Road, Hermiston, OR 97838, testified against the application.

Jeremy Carlson, 81140 Cooney Lane, Hermiston, OR 97838, testified against the application.

Ken Bonney, PO BOX 1287, Umatilla, OR 97882, testified against the application.

Travis Wood, 30056 Copper lane, Hermiston, OR 97838, testified against the application.

Chair McLane asked for public neutral testimony.

Clinton Fordice of PO BOX 653, Hermiston, OR 97838 asked questions regarding to when the proposed use would open and close.

Chair McLane explained that if the applicant chose to respond to his question they would be able to do so during the rebuttal.

Kim Nobles, 81299 Cooney Lane, Hermiston, OR 97838, asked questions in regards to capacity. Chair McLane asked for Rebuttal testimony.

David Stockdale, the city manager for the City of Umatilla, and acting as the applicant, attempted to respond to all concerns and questions brought up during public testimony and gave testimony supporting the applicant's application.

Cathy Lloyd, chairwoman of stepping stones alliances gave testimony regarding the operating procedures of the proposed use.

Roger Condie, 80450 Culp Lane, Hermiston, OR 97838, the interim director for stepping stones alliance presented testimony regarding the operating procedures of the proposed use.

Commissioner Nobles explained his frustration with the criterion not addressing pedestrian access and suggested the commission find a way to emphasize the need for pedestrian connection to the proposed use.

David Stockdale, the city manager for the City of Umatilla, explained that it can not be a part of this approval but he agreed that was a need that the City needs to address, and recommended making a note to the City Council emphasizing the need.

Commissioner Sipe explained that the school district has on average 14 kids that are qualified as homeless and asked if this facility would be able to accommodate some of those kids.

David Stockdale, the city manager for the City of Umatilla, explained that for the first two years it would not allow for children and families but would potentially be able to expand in the future to allow for those members.

Commissioner Sipe made a clarifying statement that the planning commissions job is not to decide if this is the best location but decide if this location meets the Cities code and standards.

Carla McLane and Director Seitz confirmed.

Commissioner Sipe asked the applicant if a septic system would be installed and if well water would be monitored.

The applicant responded in the affirmative.

Commissioner Nobles asked how the road would be improved and on what timeline.

Director Seitz explained it would be improved to a City Light industrial standard at the time of development or improved to a better standard with a developer agreement.

Chair McLane called for a motion to close the hearing of CU-1-22. Motion to close by Commissioner Cooper. Second by Commissioner Sipe. Motion carried 4-0

Chair McLane asked for any comments or deliberation.

The commission discussed amongst themselves what conditions of approval they wanted to apply to the application.

Commissioner Sipe proposed a motion to approve CU-1-22 with the following conditions; That a block cinder fence or privacy landscaping is required, that there is signage additions along Lind road and the connecting roads for safety considerations, and that an approved well and septic will be provided until City utilities are established, and that all other staff recommendations are applied. Seconded by Commissioner Cooper. Motion carried 4-0

6. **DISCUSSION ITEMS**

Commissioner Sipe proposed that the Planning Commission directs staff to draft a letter for City Council regarding safety concerns with possible proposal for a parks master plan connection between the project path facility and Bensel road to the county project.

Staff understood.

7. **INFORMATIONAL ITEMS**

8. ADJOURNMENT

Adjourned 9:50



CITY OF UMATILLA PLANNING COMMISSION REPORT AND RECCOMENDATION FOR ZONING PERMIT ZP-8-22

HEARING DATE: September 27, 2022

REPORT PREPARED BY: Jacob Foutz, Senior Planner

I. GENERAL INFORMATION AND FACTS

Applicant:	Ken Bonney, 81600 N. HWY 395, Hermiston, OR 97838.
Property Owners:	Ken Bonney, PO BOX 1287, Hermiston, OR 97838.
Land Use Review:	Urban Growth Area Zoning Permit review for the establishment of an accessory overflow storage for an existing business in the City of Umatilla Urban Growth Area.
Property Description:	Township 5N, Range 28, Section 22, Tax Lot 2000.
Location:	The subject property is located at 81600 N. HWY 395, Hermiston, OR 97838. The property is identified as Tax Lot 2000 on Assessors Map 5N2822.
Existing Development:	The property is currently developed as Bonney's Ag & Auto Repair.
Proposed Development:	Storage shed
Zone	1972 Umatilla County Zoning Ordinance Light- Industrial (M-1). Urban Growth Boundary.

Adjacent Land Use(s):

Adjacent Property	Zoning	Use
North	Light Industrial	Vacant Land
South	General Commercial	Family Auto Sales
East	EFU	Vacant Land
West	Light Industrial	Vacant Land

II. NATURE OF REQUEST AND GENERAL FACTS

The applicant, Ken Bonney, is requesting approval to apply a portion of the 1972 Umatilla County Zoning Ordinance Light- Industrial code that allows for the planning commission to approve a different set back than what is written in the code. In this case, the request is for a ten-foot setback, with the written setback being thirty feet. His application for a zoning permit would traditionally be a Type 1 decision processed by staff but due to the code, this application has been elevated to the Planning Commission for decision. The criterion that applies is (2) Setback of Section 3.138 Dimensional Standards of the 1972 Umatilla County Zoning Ordinance Light- Industrial code.

III. ANALYSIS

The criteria applicable to this request are shown in <u>underlined</u> text and the responses are shown in standard text. All of the following criteria must be satisfied in order for this request to be approved.

Section 3.138 Dimensional Standards

(2) Setback: No building shall be located closer than 30 feet from a lot line except by a ruling of the Planning Commission upon the request of a property owner.

Findings: The above code is the legally adopted code for the set-backs in the Light-Industrial zone of the 1972 Umatilla County Zoning Ordinance. The 30-foot setback for an industrial zone seems to be a dated standard that has survived in the 1972 code. The City of Umatilla's side yard setback in the City Light-Industrial Zone is 0 feet or 20 feet if adjacent to a residential district. This property is not adjacent to a residential district. If this property was within the Umatilla city limits this request would be approved. Given that the 1972 county code has a provision that allows for a change of the set-back distance with planning commission approval, and the fact that the current City standard would still be met if this property owner ever chose to become a part of the City of Umatilla, staff feel it is reasonable for the Planning Commission to approve the request of a 10-foot setback by the applicant.

Conclusion: The above code can be met by allowing the applicant to utilize a set-back distance of 10 feet for the proposed building. This setback of 10-feet applies to the proposed building and not the entirety of the property.

IV. SUMMARY AND DECISION

The applicant, Ken Bonney, is requesting approval to establish a new storage building for a business, Bonney Ag and Auto Repair. The applicant is requesting to place the building 10 feet from a side property line in the Light-Industrial zone of the 1972 Umatilla County Zoning Ordinance. The request appears to meet all of the applicable criteria and standards as addressed in this report. Therefore, based on the information in Sections I and II of this report, and the above criteria, findings of fact and conclusions addressed in Section III, this request, ZP-8-22, for a Zoning Permit, may be approved by Planning Commission, subject to the conditions of approval contained in Section V.

V. CONDITIONS OF APPROVAL

1. The applicant shall obtain all federal, state and local permits or licenses necessary for construction and operation of the proposed use.

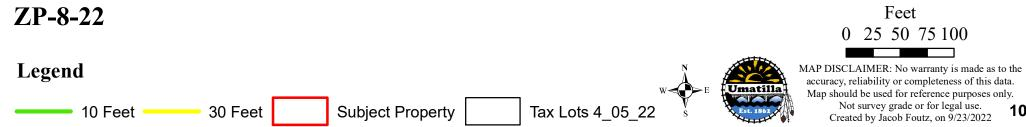
- 2. The applicant shall establish the proposed use within one year of the date of the final approval unless the applicant applies for and receives an extension prior to the expiration of the approval.
- 3. Failure to comply with the conditions of approval established herein may result in revocation of this approval.
- 4. If any historic, cultural or other archaeological artifacts, or human remains are discovered during construction, the applicant shall immediately cease construction activity, secure the site, and notify appropriate agencies including but not limited to the City of Umatilla, Oregon State Historic Preservation Office and the Confederated Tribes of the Umatilla Indian Reservation (CTUIR) Cultural Resources Protection Program.

VI. EXHIBITS

Exhibit A – Map

Exhibit B – Applicant's Site Plan and Application







Umatilla County Public Health Environmental Health Division



Land Use Compatibility Statement

This form must be completed by the Umatilla County Planning Department to ensure the proposed activity is consistent with zoning and land use regulations. Please submit completed form to Umatilla County Environmental Health.

Section 1: To be completed by the applicant: Applicant Name: Ken Bonney	Telephone: 541-922-1213.
Mailing Address: P-O- Bux 1287	Email: Kennethf @ Live . com
city: <u>Hermiston</u> , <u>ORegon</u> ,	State: OR Zip Code: 97838
Property Information: Property Owner: Ken Bonney	Physical Address: 81600 N. Highway 395
Continent	Tax Lot No: 2000 Account #: 157037

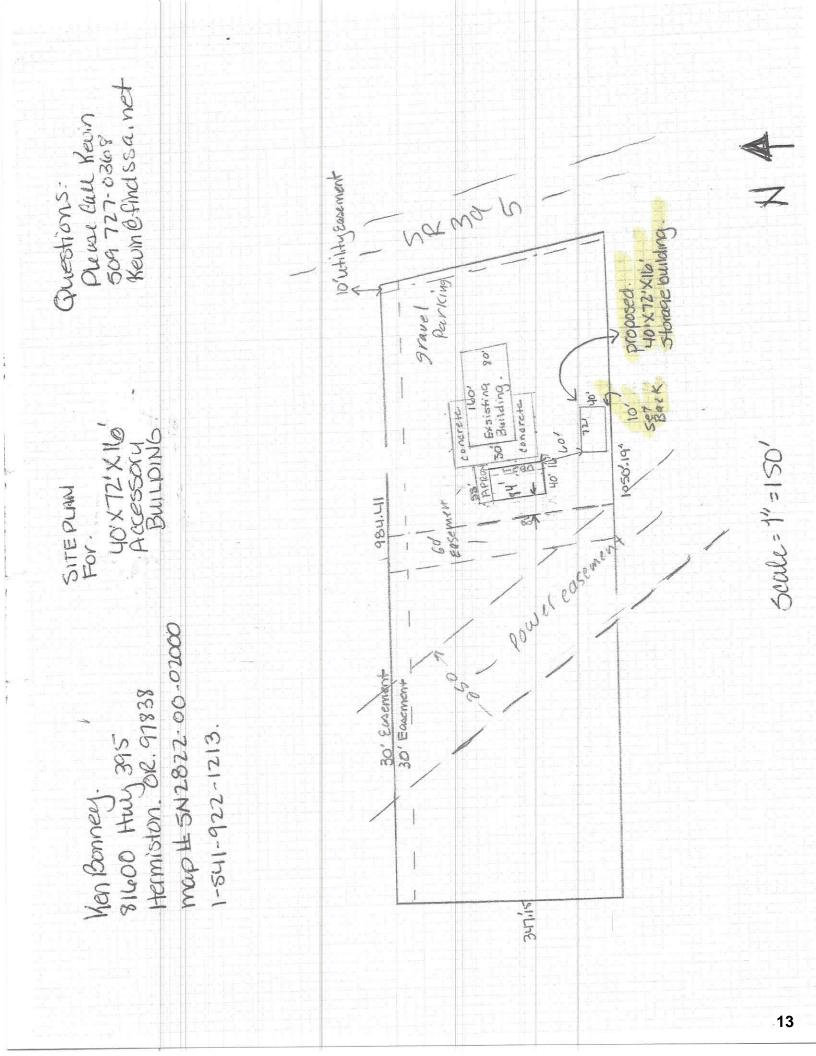
Describe the proposed use: (Use additional pages as needed)

" <u>At Business Property for Bounder's</u>, Building Will Be Used for over Flow Inventory Of Business & Parsonal Property Of Owner. Storage Of Equipment 40 ther Items Related to Business

Property Zoning: Subject to:	Location is: Insid	City Jurisdiction
Permit(s) Issued: Print Name:		
Planning Official Signature:		Date:
Telephone:	Email:	

Umatilla County Environmental Health 200 SE 3rd Street Pendleton, OR 97801 Ph: (541)278-6394 Fax: (541)278-5433 health@umatillacounty.net Umatilla County Planning Department 214 SE 4th Street Pendleton, OR 97801 Phone: (541)278-6252 Fax:(541) 278-5480 planning@umatillacounty.net

	n an the second seco	
	City of Umatilla, Oregon	**For Planning Official Use Only
	ZONING PERMIT	Permit #
Umatilla	Urban Growth Area	Issued By:
Est. 1862	(Requires site plan drawn to scule)	Date Issued:
APPLICANT/OWNER INFORMATION		CIL 027 1212
APPLICANT Ken Bonney		PHONE 541-922-1213 V Hermistor STATE OR ZIP 978
ADDRESS P.O. BOX 1287	CTT	PHONE <u>541-922-1213</u>
PROPERTY OWNER Ken Bonney	CII	TITLE AND A STATE
ADDRESS SAME	· · · · · · · · · · · · · · · · · · ·	
PROPERTY INFORMATION		110000100 min 60 710978
1. ADDRESS 81600 N Highway 3	95CTI	Y Hermiston STATE OR ZIP 9783 City Sewer D Private System & (type)
2. MAP # (T-R-S) 5N 2822 TAX	10 CANERA 14630	
299 VINGOS 2117 8484 (Acres) 8, 81 ACTCS	
3. PROPOSED USE Overflow Storage	Rusiness L. HEIGHT & SET	(from finished grade)
3. PROPOSED USE OVER TOW CATCHER	Building Height	L. Side Yard
4. VALUATION OF WORK (materials & labor)	Rear Yard	R. Side Yard
5. EXISTING DEVELOPMENT BODDey A6		
S. EXISTING DE CHORNELL'A dua la'a	0	V: 12
6. ZONING M-1 light industria		RED HOME VearSq. Pt
7. OVERLAY ZONES NONE	Make/Model	0-11-8 of the City of the matilla Zoning Ordinance (CUZ
8. ACCESS City Street D County Road D State H	a financial factor of the second factor	and entries his marting contractions in the state states and
R. ACCESS City Street County Road D State In Name of Road Hwy 395		roof, exercise siding and roofing similar in color, mate mononly used on residential dwellings. The manufactu
	home must have be	ne constructed prior to July 1, 1976 and comply with C
9. WATER SUPPLY City Water D Private Well	453.010.	
APPLICANT'S SIGNATURE AND CONSEN I hereby certify that, to the best of my knowledge the ab	TAGREEMENT	k to be performed shall be in accordance with all govern
frame and maker I depter in commit will all commune	OI INDIANO AND	sta contraction whether the proposed use is utility
electrical, plumbing, and mechanical work. I inforce	encumbrances on the property, and I certil	fy that all owners of the property consent to the use of
property for which application has been made herein.	NI and Ila	
the t	A Market	DATE 8/24/22
1. APPLICANT'S SIGNATURE	1 mart	DATE \$/24/22
2. PROPERTY OWNER'S SIGNATURE		DATE_ <u>S/2//000</u>
	For Official Use Only	
PLANNING/ZONING REVIEW	Conditi	onal Use 🛛 PERMIT #
1. LAND USE COMPATIBILITY Outright Use	Subject to Section -	
2. BUILDING SETBACKS/MAXIMUM HEIGHT C	OMPLY? Yes 🖾 No 🖾 3, FLOODZO	NE [*] Yes No C If Yes, Zone
4. WETLANDS* Yes D No D If Yes, Type	FEMA Map #	Base Flood Elevation
	nied [] Reason for Denial	
5. ZONING AUTHORIZATION Approved De	RIEG LI Reason for second	
		Date
PLANNING SIGNATURE	Title	
		The second s



2. MAP # (T-R-S) $5N 2 8 22$ TAX LOT 2000 DEQ P. Lot Size $389 \times 1050 \times 347 \times 984$ (Acres) $8 \cdot 81$ 11. HEIGE 3. PROPOSED USE <u>Overflow Storage</u> Building 4. VALUATION OF WORK (materials & labor) Rear Y 5. EXISTING DEVELOPMENT <u>Beaneg</u> A68 Auto repair Riparts 6. ZONING <u>M-1</u> light industrial 12. MAN 7. OVERLAY ZONES <u>None</u> Note: Per a manufa 8. ACCESS City Street County Road State Hwy A Private Rd a size, have	Permit # $2P^2 - 10$ Issued By: <u>B</u> . <u>Seitz</u> Date Issued: <u>12/5/18</u> PHONE <u>541-922-1213</u> PHONE <u>541-922-1213</u> PHONE <u>STATE OR ZIP 97838</u> PHONE <u>ZIP</u> CITY <u>Hermiston</u> STATE <u>OR ZIP 97838</u> ATION City Sewer II Private System <u>E</u> (type) Private System <u>E</u> (type) IT & SETBACKS g Height <u>161</u> (from finished grade) L. Side Yard <u>1967</u> R. Side Yard <u>1967</u> IFACTURED HOME Year <u>Sq. Ft</u>
QO18 (Requires site plan drawn to sc APPLICANT/OWNER INFORMATION (Requires site plan drawn to sc APPLICANT KeA BeAAct ADDRESS POPERTY OWNER Serve ADDRESS PROPERTY OWNER Serve ADDRESS Serve Serve ADDRESS Serve Serve PROPERTY INFORMATION 10. SANT 1. ADDRESS SlbOO M Highway 395 1. ADDRESS SlbOO M Highway 395 1. ADDRESS SlbOO N Highway 395 2. MAP # (T-R-S) SN 2 8.22 TAX LOT 2000 1. ADDRESS SlbOO X Highway 395 Buildin 2. MAP # (T-R-S) SN 2 S 2.2 TAX LOT 2000 10. SANT 2. MAP # (T-R-S) SN 2 S 2.2 TAX LOT 2000 10. SANT 3. PROPOSED USE OVER flow Storage Buildin Front N 4. VALUATION OF WORK (materials & habor) Rear Y Sec Rear Y 5. EXISTING DEVELOPMENT Bonde Make Note: For a manufe	Issued By: <u>B. Seitz</u> Date Issued: <u>12/5/18</u> PHONE <u>541-922-1213</u> PHONE <u>541-922-1213</u> PHONE <u>21P 97838</u> PHONE <u>21P 97838</u> PHONE <u>21P 97838</u> CITY <u>Hermistion</u> state <u>OR</u> <u>21P 97838</u> ATION City Sewer II Private System & (type) IT & SETBACKS g Height <u>51</u> (from finished grade) L. Side Yard <u>1054</u> R. Side Yard <u>1954</u> MI & Side Yard <u>1954</u> MI & Side Yard <u>1954</u> MI & Side Yard <u>1954</u> MI & Side Yard <u>1954</u> DESCREAT
QOIS (Requires site plan drawn to sc APPLICANT/OWNER INFORMATION APPLICANT Senney ADDRESS POPERTY OWNER ADDRESS PROPERTY OWNER ADDRESS Senney ADDRESS Senney ADDRESS PROPERTY INFORMATION 1. ADDRESS SlbOO M. Highway 395 1. ADDRESS SlbOO M. Highway 395 1. ADDRESS SlbOO M. Highway 395 1. ADDRESS SlbOO MAP # (T-R-S) SN2 S. PROPOSED USE Overflow Ster Storage Buildin Front Rear Y Storage S. EXISTING DEVELOPMENT Benneg B. ACCESS City Street County Road State Hwy Storage Name of Road HWY Y Yes Name of Road Yes Yes State Hwy Storage Name of Road Yes Yes State Hwy Storage Name of Road Yes	Date Issued: $12/5/18$ PHONE $541-922-12.13$ CITY Hermiston PHONE $21P.97838$ PHONE $21P.97838$ CITY STATE CITY STATE CITY STATE CITY Hermiston STATE ZIP CITY STATE CITY Hermiston STATE ZIP CITY Itermiston STATE ZIP CITY Hermiston State State CITY Itermiston State State State <t< td=""></t<>
APPLICANT/OWNER INFORMATION APPLICANT Ken Benney ADDRESS PO Box 1227 PROPERTY OWNER Same ADDRESS PROPERTY INFORMATION 1. ADDRESS 81600 N Highway 3 95 1. APPLICANTON OF WORK (materials & labor) Rear Y 5. EXISTING DEVELOPMENT BOAAGY AG & Auto repair 8. ACCESS City Street O County Road State Hwy & Private Rd I Name of Road HWY 3 95 9. WATER SUPPLY City Water D Private Wellyd APPLICANT'S SIGNATURE AND CONSENT AGREEMENT I hereby certify that, to the best of my kanowledge the above information is true and correct laws and rules. I agree to comply with all conditions of approval that may be attached idetectical plumbing. and machanical work. I further understand that, as the applicant, prohibited by any deed restrictions, easements or other enumbrances on the property, a property for which application has been made herein. 1. APPLICANT'S SIGNATURE	PHONE $541-922-12.13$ CITY Hermiston PHONE $21P$ CITY STATE CITY STATE CITY STATE CITY STATE CITY STATE CITY Hermiston STATE ZIP CITY Hermiston STATE ZIP CITY Hermiston STATE ZIP CITY Hermiston STATE OR CITY Hermiston STATE OR CITY Hermiston State State State State <t< td=""></t<>
APPLICANT Ken Benney ADDRESS PO Box 1287 PROPERTY OWNER Same ADDRESS PROPERTY INFORMATION 1. ADDRESS 81600 N Highway 395 1. ADDRESS 816 1. APPLICANT'S SIGNATURE AND CONSENT ACREEMENT 1. APPLICANT'S SIGNATURE	CITY Hermisten STATE OR ZIP 97828 PHONE
ADDRESS PO Box 1227 ADDRESS POPERTY OWNER Same ADDRESS PROPERTY INFORMATION 1. ADDRESS SIGNATURE ADDRESS SIGNATURE ADDRESS SIGNATURE ADDRESS SIGNATURE ADDRESS SIGNATURE ADDRESS SIGNATURE ADDRESS SIGNATURE ADDRESS SIGNATURE ADDRESS PO Box 1227 ADDRESS PROPERTY INFORMATION 12. MAR ADDRESS SIGNATURE ADDRESS SIGNATURE ADDRESS SIGNATURE ADDRESS PO Box 1227 ADDRESS PO Box 1227 ADDRESS POPERTY INFORMATION ADDRESS SIGNATURE ADDRESS POPERTY OWNER (materials & hobor) ADDRESS SIGNATURE ADDRESS POPERTY INFORMATION 10. SANT 10. SANT 11. HEIG Buildin Front Y S. EXISTING DEVELOPMENT BOAAEY AG & Auto repair 11. HEIG 11. HEIG 11. HEIG 11. HEIG 11. HEIG 11. HEIG 11. HEIG 11. HEIG 11. HEIG 11. HEIG 12. MAN Nater 12. MAN Nake/ Nake/ 12. MAN 12. MAN 12. MAN 12. MAN 12. MAN 13. MAR 14. MAR 14. MAR 14. MAR 14. MAR 15. OTO 15. CONTROLOGY 10. SANT 10. SANT 1	CITY Hermisten STATE OR ZIP 97828 PHONE
PROPERTY OWNER Same ADDRESS PROPERTY INFORMATION 1. ADDRESS SlbOO M Highway 395 1. ADDRESS SlbOO M Highway 395 1. ADDRESS SlbOO M Highway 395 1. ADDRESS SlbOO N Highway 395 2. MAP # (T-R-S) SN 2.82.2 TAX LOT 2000 1. ot size 389 x 1050 x 347 x 484 (Accres) 8.81 3. PROPOSED USE Overflow Storage Buildin 4. VALUATION OF WORK (materials & labor) Rear Y 5. EXISTING DEVELOPMENT Bonney AG B Autor repair 6. ZONING M-1 light industrial 12. MAN Name of Road HWY 325 Road # 12. MAN Name of Road HWY 325 Road # 12. MAN Name of Road HWY 325 Road # 12. MAN Name of Road HWY 325 Road # 12. MAN Name of Road HWY 325 Road # 12. MAN Name of Road HWY	PHONE CITY STATE ZIP CITY Hermisten STATE OR ZIP 97838 ATION City Sewer II Private System Q (type) ermit # (if private) Private System Q (type) IT & SETBACKS (from finished grade) g Height 61 (from finished grade) 'ard 10 Cit L. Side Yard (05t) ard 321 from R. Side Yard 1955 II Generation Sq. Et IFACTURED HOME Year Sq. Et
ADDRESS PROPERTY INFORMATION 1. ADDRESS 81600 N Highway 395 1. ADDRESS 81600 N Highway 395 1. ADDRESS 81600 N Highway 395 2. MAP # (T-R-S) 5N 2 8 2.2 TAX LOT 2000 Lot Size 389 × 1050 × 347 × 484 (Acres) 8.81 10. SANIT 3. PROPOSED USE Overflow 5tor age Buildin 4. VALUATION OF WORK (materials & labor) Rear Y Rear Y 5. EXISTING DEVELOPMENT Beaneg A6 8 Auto repair Ripari 6. ZONING M-1 light industrial 12. MAN 7. OVERLAY ZONES Mone Name of Road Y Y 295 Road # Note: Per a manefisize, have and appe 8. ACCESS City Street □ County Road □ State Hwy № Private Rd □ Note: Per a manefisize, have and appe 9. WATER SUPPLY City Water □ Private Well № 455.010 APPLICANT'S SIGNATURE AND CONSENT AGREEMENT Intereby certify that, to the best of my knowledge the above information is true and correct laws and rules. I agree to comply with all conditions of approval that may be attached telectrical, plumbing, and mechanical work. I further understand that, as the app	$\begin{array}{c} CITY \\ \hline Hermiston State OR \\ ZIP 97838 \\ ATION City Sewer II \\ Private System Q (type) \\ \hline \\ armit # (if private) \\ \hline \\ IT & SETBACKS \\ g Height \\ \hline b1 \\ (from finished grade) \\ \hline \\ IT & SETBACKS \\ g Height \\ \hline b1 \\ (from finished grade) \\ \hline \\ L. Side Yard \\ \hline \hline \\ OD \\ H \\ R. Side Yard \\ \hline \hline \\ DD \\ \hline \\ \\ SCrient \\ \hline \\ \\ TFACTURED HOME \\ Year \\ \hline \\ Sq. Et \\ \hline \\ \\ \\ \\ \\ \\ \\ \\ \\ \\ \\ \\ \\ \\ \\ \\ \\ $
PROPERTY INFORMATION 1. ADDRESS 81600 M Highway 395 1. ADDRESS 5N2822 TAX LOT 2000 10. SANIT 2. MAP # (T.R.S) 5N2822 TAX LOT 2000 DEQ P. Lot Size 389 x 1050 x 347 x 934 (Acres) 8.81 11. HEIG 3. PROPOSED USE Overflow Storage Buildin 4. VALUATION OF WORK (materials & labor) Rear Y Rear Y 5. EXISTING DEVELOPMENT Benney AGE Autor copair Ripari 6. ZONING M-1 light industria 12. MAN 7. OVERLAY ZONES Mone Nate Note: Per 8. ACCESS City Street D County Road D State Hwy M Private Rd Note: Per 9. WATER SUPPLY City Water D Private WellM 455.010 APPLICANT'S SIGNATURE AND CONSENT A GREEMENT I hereby certify that, to the best of my knowledge the above information is true and correct laws and rules. I agree to comply with all conditions of approval that may be attached i electrical, plumbing, and mechanical work. I further miderstand that, as the applicant, prohibited by any deed restrictions, easements or other encombrances on the applicant, prohibited by any deed restrictions, easements or other encombrances on the applicant, prohibited by any deed	ATION City Sewer [] Private System (2) (type) rmit # (if private) IT & SETBACKS g Height (from finished grade) ard (from finished grade) L. Side Yard R. Side Yard IFACTURED HOME Year Sq. Ft Model
1. ADDRESS 81600 N Highway 395 1. ADDRESS 81600 N Highway 395 2. MAP # (T-R-S) 5N2 322 TAX LOT 2000 Lot Size 359 1050 x 347 494 (Acres) 6.81 3. PROPOSED USE Overflow Storage Buildin 4. VALUATION OF WORK (materials & labor) Rear Y 5. EXISTING DEVELOPMENT Benneg AG & Adv repair Ripari 6. ZONING M-1 light industrial 12. MAN Nake/ Note: Period a manufa size, have 8. ACCESS City Street County Road State Hwy K Private Rd Note: Period 9. WATER SUPPLY City Water Private Well K Note: Period a manufa 9. WATER SUPPLY City Water Private Well K Address and correct ApplicANT'S SIGNATURE And poporal that may be attached teledition, assements or other muderstand that, as the applicant, property for which application has been made herein. Address attached televice.	ATION City Sewer [] Private System (Q_ (type) rmit # (if private) IT & SETBACKS g Height (from finished grade) /ard (from finished grade) /ard (from finished grade) L. Side Yard R. Side Yard IFACTURED HOME Year Sq. Ft Model
2. MAP # (T-R-S) 5N 2 822 TAX LOT 2000 10. SANIT 2. MAP # (T-R-S) 5N 2 822 TAX LOT 2000 10. SANIT Lot Size 389 x 1050 x 347 x 484 (Acres) 8.81 11. HEIG 3. PROPOSED USE Overflow Storage 11. HEIG 4. VALUATION OF WORK (materials & labor) Rear Y 5. EXISTING DEVELOPMENT Beaney AG 8 Autor repair Ripari 6. ZONING M-1 ight industrial 12. MAN Nake/ 7. OVERLAY ZONES None 8. ACCESS City Street □ County Road □ State Hwy Å 9. WATER SUPPLY City Water □ Private Well Å Note: Per a manufer size, have and appehome must size, have and appehome must size, have and appehome must size information is true and correct laws and rules. I agree to comply with all conditions of approval that may be attached electrical, plannbing, and mechanical work. I further understand that, as the applicant, prohibited by any deed restrictions, casements or other encumbrances on the property, a property for which application has been made herein. 1. APPLICANT'S SIGNATURE See Aft achecd	IT & SETBACKS g Height <u>161</u> (from finished grade) 'ard <u>1004</u> L. Side Yard <u>1054</u> R. Side Yard <u>1554</u> un <u>Generat</u> IFACTURED HOME Year <u>Sq. Et</u>
Lot Size <u>389 x 1050 x 347 x 484</u> (Acres) <u>8.81</u> 1. HEIGI 3. PROPOSED USE <u>Overflow</u> <u>Storage</u> 4. VALUATION OF WORK (materials & labor) 5. EXISTING DEVELOPMENT <u>Benneg</u> <u>AGB</u> <u>Auto</u> <u>repair</u> Ripari 6. ZONING <u>M-1</u> <u>light</u> <u>industrial</u> 12. MAN 7. OVERLAY ZONES <u>None</u> 8. ACCESS City Street County Road State Hwy A Private Rd Make Note: Per 8. ACCESS City Street County Road State Hwy A Private Rd Alappe Name of Road <u>HWY</u> <u>3.95</u> Road <u>H</u> 9. WATER SUPPLY City Water Private Well A <u>APPLICANT'S SIGNATURE AND CONSENT AGREEMENT</u> Ihereby certify that, to the best of my knowledge the above information is true and correct laws and rules. I agree to comply with all conditions of approval that may be attached to electrical, plumbing, and mechanical work. I further understand that, as the applicant, prohibited by any deed restrictions, easements or other encumbrances on the property, a property for which application has been made herein. 1. APPLICANT'S SIGNATURE <u>See Affached</u>	IT & SETBACKS g Height <u>16¹</u> (from finished grade) (ard <u>10 0¹</u> L. Side Yard <u>100</u> ard <u>32¹ from</u> R. Side Yard <u>100</u> HACTURED HOME Year Sq. Et
3. PROPOSED USE Overflow Storage II. HEIG 3. PROPOSED USE Overflow Storage Buildin 4. VALUATION OF WORK (materials & labor)	g Height 61 (from finished grade) 'ard 10 0'4 L. Side Yard 1004 ard 33' from R. Side Yard 1904 I. Side Yard 1904 R. Side Yard 1904 Wodel Sq. Et
4. VALUATION OF WORK (materials & labor) Front 1 8. EXISTING DEVELOPMENT Beaney AGB Auto repair Ripari 6. ZONING M-1 light industrial 12. MAN 7. OVERLAY ZONES Mone 12. MAN 7. OVERLAY ZONES Mone Nake 8. ACCESS City Street C County Road State Hwy & Private Rd 1 Name of Road TWY 325 Road # Note: Per 8. ACCESS City Street C County Road Private Well & Note: Per 9. WATER SUPPLY City Water Private Well & State Hwy & Private Rd 1 14. APPLICANT'S SIGNATURE AND CONSENT AGREEMENT 1. APPLICANT'S SIGNATURE Mathematical work. I further understand that, as the applicant, prohibited by any deed restrictions, easements or other encumbrances on the property, a 1. APPLICANT'S SIGNATURE Method work. I further understand that, as the applicant, prohibited by any deed restrictions, easements or other encumbrances on the property, a 1. APPLICANT'S SIGNATURE Method work. I further understand that, as the applicant, prohibited by any deed restrictions, easements or other encumbrances on the property, a 1. APPLICANT'S SIGNATURE Method work. I further understand that, as the applicant, prohibited by any deed restrictions, easements or other encumbrances on the property, a 1. APPLICANT'S SIGNATURE Method work. I further understand that, as the applicant, prohibited by any deed restrictions, easements or other encumbrances on the property, a 1. APPLICANT'S SIGNATURE Method work. I further understand that, as the applicant, prohibited by any deed restrictions, easements or other encumbrances on the property, a 1. APPLICANT'S SIGNATURE Method work. I further understand that, as the applicant, prohibited by any deed restrictions, easements or other encumbrances on the property, a 1. APPLICANT'S SIGNATURE Method work. I further understand that, as the applicant, prohibited by any deed restrictions, easements or other encumbrances on the property and prove the property for which application has been made herein.	Vard <u>10 0'4</u> ard <u>32' from</u> R. Side Yard <u>1907</u> R. Side Yard <u>1907</u> R. Side Yard <u>1907</u> R. Side Yard <u>1907</u> Sq. Et-
4. VALUATION OF WORK (materials & labor)	ard <u>321 from</u> R. Side Yard <u>1967</u> IFACTURED HOME Year Sq. Et
5. EXISTING DEVELOR MENT	FACTURED HOME Year Sq. Et
7. OVERLAY ZONES None Make/ 7. OVERLAY ZONES None Make/ 8. ACCESS City Street D County Road D State Hwy A Private Rd D Name of Road YWY 325 Road #	Widdel
7. OVERLAY ZONES None Make/ 8. ACCESS City Street □ County Road □ State Hwy A Private Rd □ Name of Road HW 3 2.5 Road # and apper 9. WATER SUPPLY City Water □ Private Well A Attached to the best of my knowledge the above information is true and correct laws and rules. I agree to comply with all conditions of approval that may be attached to electrical, plumbing, and mechanical work. I further understand that, as the applicant, prohibited by any deed restrictions, easements or other encumbrances on the property, a property for which application has been made herein. See Attached 1. APPLICANT'S SIGNATURE See Attached Attached	
Note: Note: Private Rd I Name of Road YW 3 25 Road #	A A A A A A A A A A A A A A A A A A A
I hereby certify that, to the best of my knowledge the above information is true and correct laws and rules. I agree to comply with all conditions of approval that may be attached t electrical, plumbing, and mechanical work. I further understand that, as the applicant, prohibited by any deed restrictions, easements or other encumbrances on the property, a property for which application has been made herein.	Section 10-11-3 of the crifti-sectional, at least 1,000 square feet in a pitched roof, exterior siding and roofing similar in color, material arance commonly used on residential dwellings. The manufactured st have bene constructed prior to July 1, 1976 and comply with ORS
I hereby certify that, to the best of my knowledge the above information is true and correct laws and rules. I agree to comply with all conditions of approval that may be attached t electrical, plumbing, and mechanical work. I further understand that, as the applicant, prohibited by any deed restrictions, easements or other encumbrances on the property, a property for which application has been made herein.	
	its for looping whether the proposed use is limited or
***For Official Use Only	(# # #
PLANNING/ZONING REVIEW 1. LAND USE COMPATIBILITY Outright Use □ Subject to Standards □	Conditional Use PERMIT #
	OODZONE* Yes I No A If Yes, Zone
	IA Map # Base Flood Elevation
4. WEILANDS ITSU IN A SUSSIE	•
5. ZONING AUTHORIZATION Approved Denied Reason for Denial	
PLANNING SIGNATURE Barth T	P 1 01 1 - 10 10 11
	Title City Planner Date 12/5/18



City of Umatilla Planning Commission REPORT AND RECOMMENDATION for STREET VACATION SV-2-22

DATE OF HEARING: September 27, 2022

REPORT PREPARED BY: Jacob Foutz, Senior Planner

I. GENERAL INFORMATION AND FACTS

Applicant:	City of Umatilla P.O Box 130 Umatilla, Oregon 97882
Type of Review:	Petition for Street Vacation of Public Street
Area Requested for Vacation:	West of Lind road, which run perpendicular to HWY 395.
Adjacent Land Use(s):	Surrounding Land Use is Light industrial and General rural.

II. NATURE OF REQUEST/APPLICABLE STATE REGULATIONS; COMPREHENSIVE PLAN AND ZONING ORDINANCE PROVISIONS

The applicant in this matter, City of Umatilla, seek approval of a street vacation for an abandoned portion of Driver Ave. Due to the fact that the City of Umatilla does not have review standards or procedures adopted as part of its municipal code, the City must follow the requirements under ORS chapter 271 for considering a request to vacate a street or public way. To the extent that any Comprehensive Plan policies or provisions apply to the request, such as the street being identified as a necessary component of the transportation system plan, such factors must be considered when deciding whether to approve or deny the request. Under ORS chapter 271, approval or denial of a request for a street vacation is not a land use decision and cannot be appealed as such. However, pursuant to ORS 271.130(4) any property owner affected by a decision approving a vacation may appeal the City's decision to circuit court.

III. Analysis

ORS Chapter 217

ORS Chapter 271 addresses the requirements and procedures for any person seeking to vacate a street and the review standards on which a decision to approve or deny a request must be based. The criteria applicable to this request are shown in <u>underlined</u> text and the responses are shown in standard text. All of the following criteria must be satisfied in order for this request to be approved.

ORS 271.130 Vacation on city governing body's own motion

The city governing body may initiate vacation proceedings authorized by ORS 271.080 (Vacation in incorporated cities) and make such vacation without a petition or consent of property owners. Notice shall be given as provided by ORS 271.110 (Notice of hearing), but such vacation shall not be made before the date set for hearing, nor if the owners of a majority of the area affected, computed on the basis provided in ORS 271.080 (Vacation in incorporated cities), object in writing thereto, nor shall any street area be vacated without the consent of the owners of the abutting property if the vacation will substantially affect the market value of such property, unless the city governing body provides for paying damages. Provision for paying such damages may be made by a local assessment, or in such other manner as the city charter may provide.

Two or more streets, alleys, avenues and boulevards, or parts thereof, may be joined in one proceeding, provided they intersect or are adjacent and parallel to each other.

No ordinance for the vacation of all or part of a plat shall be passed by the governing body until the city recording officer has filed in the office of the city recording officer or indorsed on the petition for such vacation a certificate showing that all city liens and all taxes have been paid on the lands covered by the plat or portion thereof to be vacated.

Any property owner affected by the order of vacation or the order awarding damages or benefits in such vacation proceedings may appeal to the circuit court of the county where such city is situated in the manner provided by the city charter. If the charter does not provide for such appeal, the appeal shall be taken within the time and in substantially the manner provided for taking an appeal from justice court in civil cases.

Findings: This street vacation has been initiated by the City of Umatilla to vacate the ROW for the extension of water to the power city area. Notice has been given as directed in ORS 271.110.

Conclusion: The street vacation of a portion of Driver Ave has been initiated by the City and has been noticed correctly according to ORS 271.110.

ORS 271.110 Notice of hearing.

(1) <u>The city recorder or other recording officer of the city shall give notice of the petition and hearing by publishing a notice in the city official newspaper once each week for two</u>

consecutive weeks prior to the hearing. If no newspaper is published in such city, written notice of the petition and hearing shall be posted in three of the most public places in the city. The notices shall describe the ground covered by the petition, give the date it was filed, the name of at least one of the petitioners and the date when the petition, and any objection or remonstrance, which may be made in writing and filed with the recording officer of the city prior to the time of hearing, will be heard and considered.

- (2) Within five days after the first day of publication of the notice, the city recording officer shall cause to be posted at or near each end of the proposed vacation a copy of the notice, which shall be headed, "Notice of Street Vacation," "Notice of Plat Vacation" or "Notice of Plat and Street Vacation," as the case may be. The notice shall be posted in at least two conspicuous places in the proposed vacation area. The posting and first day of publication of such notice shall be at least 14 days before the hearing.
- (3) <u>The city recording officer shall, before publishing such notice, obtain from the petitioners a sum sufficient to cover the cost of publication, posting and other anticipated expenses.</u> <u>The city recording officer shall hold the sum so obtained until the actual cost has been ascertained, when the amount of the cost shall be paid into the city treasury and any surplus refunded to the depositor.</u>

Findings: The City's official newspaper for providing public notice is the East Oregonian. The City published a notice of the application for the proposed street vacation in the East Oregonian on September 13, 2022 and September 20, 2022. On September 12, 2022, the City posted a public notice of street vacation signs at each end of the area proposed to be vacated. The initial hearing before the City Planning Commission will be held on September 27, 2022.

Conclusion: The City published in the East Oregonian notice of the proposed street vacation once each week for two consecutive weeks prior to the hearing and posted public notice of street vacation signs at each end of the area proposed to be vacated.

ORS 271.120 Hearing; determination

At the time fixed by the governing body for hearing the petition and any objections filed thereto or at any postponement or continuance of such matter, the governing body shall hear the petition and objections and shall determine whether the consent of the owners of the requisite area has been obtained, whether notice has been duly given and whether the public interest will be prejudiced by the vacation of such plat or street or parts thereof. If such matters are determined in favor of the petition the governing body shall by ordinance make such determination a matter of record and vacate such plat or street; otherwise it shall deny the petition. The governing body may, upon hearing, grant the petition in part and deny it in part, and make such reservations, or either, as appear to be for the public interest. **Findings:** The required public notice requirements were addressed and found to be met. In order to complete review of this provision, the City must decide whether the "public interest will be prejudiced by the vacation" if approved, and whether any reservations are necessary to protect the public interest.

Conclusion: The portion that has been proposed to be vacated has been abandoned not used for ROW for many years, and it is in the public interest to vacate the unused portion so it can be utilized in delivering water and sewer services to the surrounding area.

B. City of Umatilla Comprehensive Plan

To the extent that any Comprehensive Plan policies, transportation system plans or other plan provisions apply to the area proposed for vacation, the City must give consideration to those in determining whether the public interest will be prejudiced or whether any reservations are necessary.

Findings: City staff reviewed the pertinent portions of the Comprehensive Plan; no portions of the plan will be adversely affected.

Conclusion: No Comprehensive Plan or implementing provisions of the Plan will be adversely affected by approving the vacation of the abandoned and unused portion of Driver Ave.

IV. SUMMARY AND RECOMMENDATION

The applicant, City of Umatilla, has met the procedural requirements for their request to vacate an abandoned and unused portion of Driver Ave. In addition, the City finds the area proposed to be vacated as not needed by the public.

Therefore, based on the information in Sections I and II of this report, and the applicable State and City regulations, findings of fact and conclusions contained in Section III, the Umatilla City Planning Commission recommends approval of this request, SV-2-22, to vacate a portion of Driver Ave subject to the conditions under Section V of this report.

V. CONDITIONS OF APPROVAL

- 1. The applicants shall have one year from the date of this approval to complete all subsequent requirements for recording the ordinance adopted by the City Council that is necessary to give legal effect to the street vacation.
- 2. Failure to comply with all conditions of approval contained in Section V of this report will result in nullification of the approval granted herein.

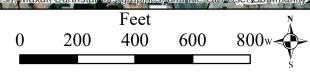
VI. EXHIBITS

Exhibit A – Map showing area of street proposed to be vacated.



SV-2-22 WATER TOWER STREET VACATION





MAP DISCLAIMER: No warranty is made as to the accuracy, reliability or completeness of this data. Map should be used for reference purposes only. Not survey grade or for legal use. Created by Jacob Foutz, on 9/9/2022





City of Amatilla

700 6th Street, PO Box 130, Umatilla, OR 97882 City Hall (541) 922-3226 Fax (541) 922-5758

MEMORANDUM TO CITY COUNCIL FROM PLANNING COMMISSION

TO:	Mayor Dedrick and City Council Members
	David Stockdale, City Manager
	Nanci Sandoval, City Recorder
FROM:	Chair McLane and Planning Commission Members
DATE:	September 27, 2022
RE:	CU-1-22, Project path pedestrian access.

At its August 23, 2022 regular meeting, the Planning Commission held a public hearing and unanimously approved a Conditional Use application (CU-1-22) that is commonly referred to as Project Path (Practical Assistance through Transitional Housing).

This meeting was heavily attended, the Planning Commission heard testimony from eighteen different individuals with varying positions of support, opposition, and even neutral comments. The Commission heard many arguments for and against, some which were applicable to land use law and others not. The Commission understands and takes seriously its responsibility to make its decisions based on clear and objective criteria that is legally adopted by the City.

However, this does not discredit concerns that are brought up by the public that cannot be addressed as part of the land use application. One of these such concerns which resounds with the Commission is that of pedestrian safety for those who will access the services being provided by Project Path. Not all users of the facility will choose to access the facility by vehicular modes of transportation, therefore relying on other multi-modal forms of transportation.

As the site for Project Path lays within the City of Umatilla Light-Industrial Zone on Lind Road, there are no facilities that can safely accommodate pedestrians to and from the site. The Planning Commission strongly urges the City Council to look at ways in which the City of Umatilla can provide multi-modal forms of transportation to the Project Path site.

In our discussions as a commission it became clear that there is no one easy solution, many may need to be discussed and pondered. One such solution that could be applied in this situation would be to adopt a route from the subject site, South to Bensel Road and West down to Old River Road, as part of the City of Umatilla's master trail plan which could then connect in with the Umatilla County Regional Trail Plan.

We feel the great responsibility to ensure all members of our community can be safe as they access the facilities and services that they need. We hope you will take our recommendation, and plan for a way to ensure that this facility can be equitably accessed.

Sincerely,

Chair McLane, Umatilla Planning Commission

Х

Bruce McLane Planning Commission Chair